Apheleia Άφέλεια Erasmus+

ck art O SIES W or the public r e for

sustainable develop case community of Extremadura

ose Julio García Arranz

ntegration Cultural Landsoape management for Local and

Mação (Ponugal) - Nuncipal Auditorium "Ekno Pereira

patrimonio&ARTE

UNIÓN EUROPEA

Fondo Europeo de Desarrollo Regional Fondo Social Europeo Una manera de hacer Europa

GOBIERNO DE EXTREMADURA Consejería de Empleo, Empresa e Innovación

Part I:

The prehistoric rock art of the Region of Extremadura (Spain)

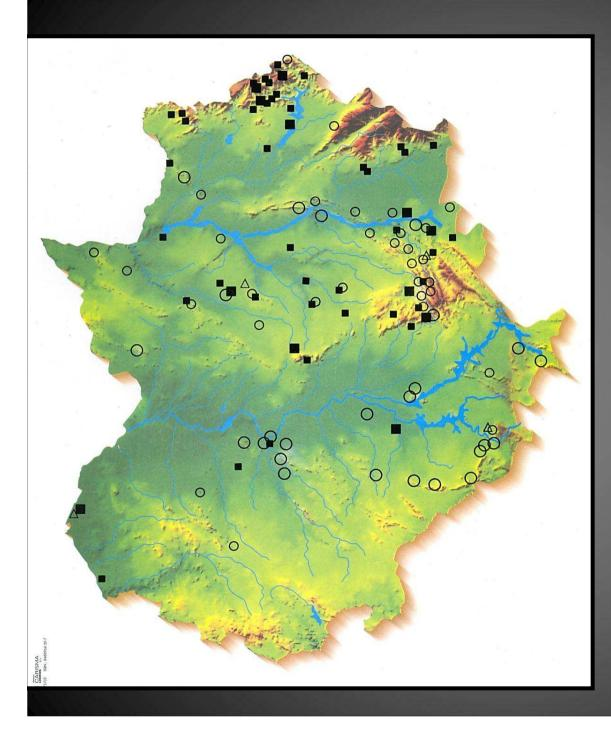
Location of the Region of Extremadura in the Iberian Peninsula



Extremadura is an area with a rich cultural heritage, which includes several historic-artistic sites declared World Heritage by the UNESCO



One of the heritage element more spreaded throughout its territory is rock art.




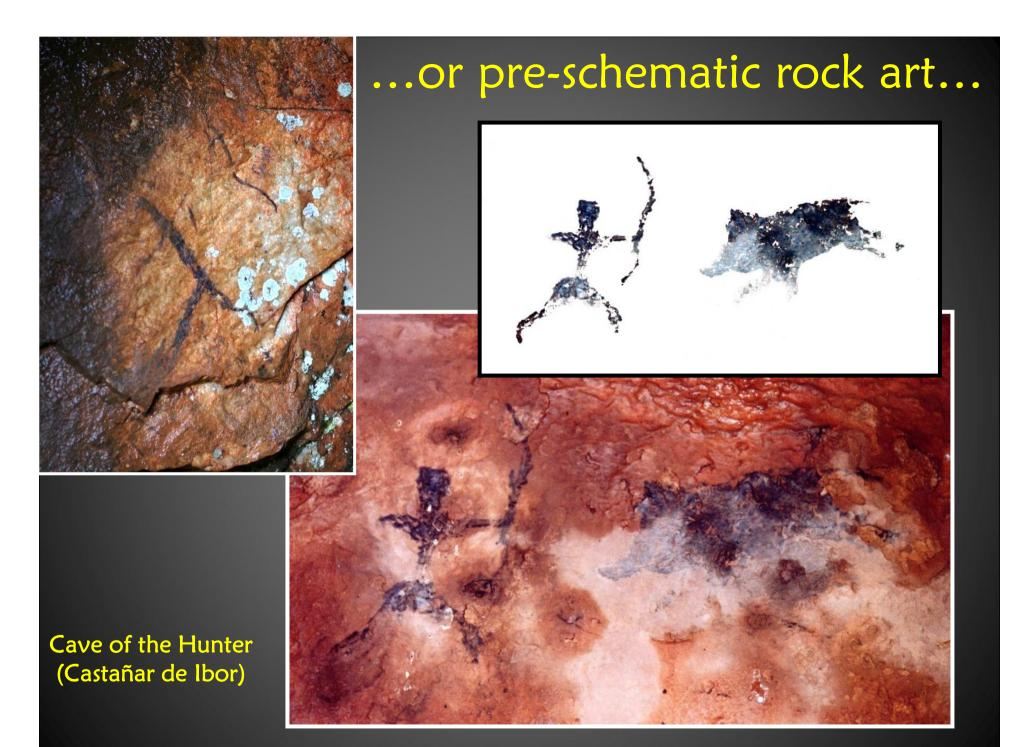
The Region of Extremadura has in its territory about 450 sites with rock paintings and about 500 sites with rock engravings catalogued to date.



From palaeolithic rock art...

(Doe and hand in negative) Maltravieso's Cave (Cáceres)







... to schematic rock paintings...



Castillo's Cave Torrejón el Rubio










... or historic rock engravings.

Roman swords. Tesito de los cuchillos. Pinofranqueado The largest set of prehistoric rock art in Extremadura corresponds to schematic rock paintings. Schematic rock paintings can be shown on two different kinds of stone, which determines its situation in the landscape:



1) Schematic rock paintings on granite.






Its main features are: 1) Situation in high areas of mountains; 2) great visibility of the environment and of the river basins.



Cancho de la Burra shelter (Cañamero)

Shelters with rock paintings of La Calderita (La Zarza)



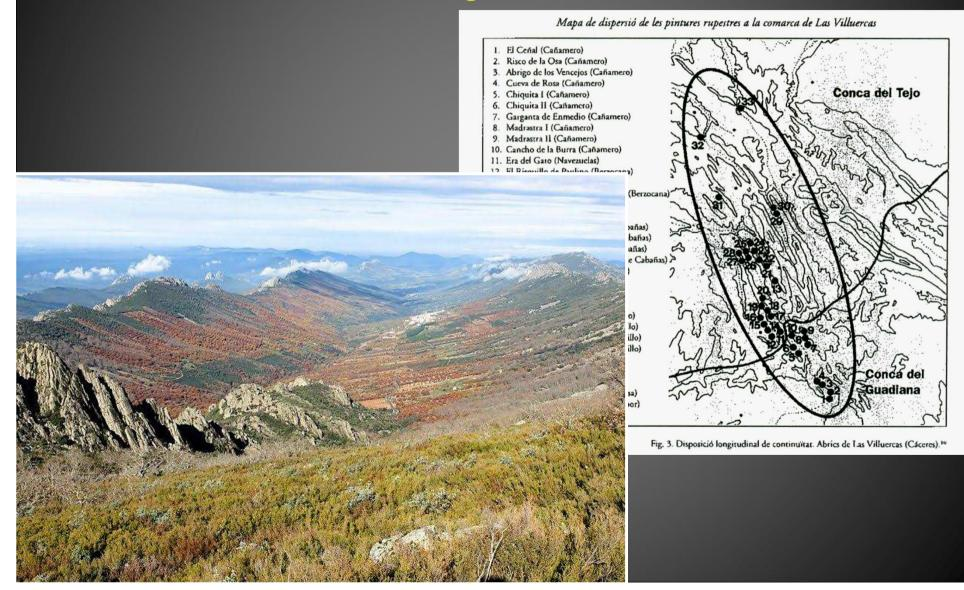
View from the rock shelters of La Calderita (La Zarza)



Part II: Integration of the rock schematic paintings in cultural or natural routes.

The regional abundance and special location of the places with rock paintings allows its integration in cultural or natural itineraries.

Specifically, the places with schematic paintings are distributed longitudinally on the mountainous areas, which facilitates their integration into cultural itineraires.



There are very different kinds of cultural routes in which sites with rock paintings have been integrated.

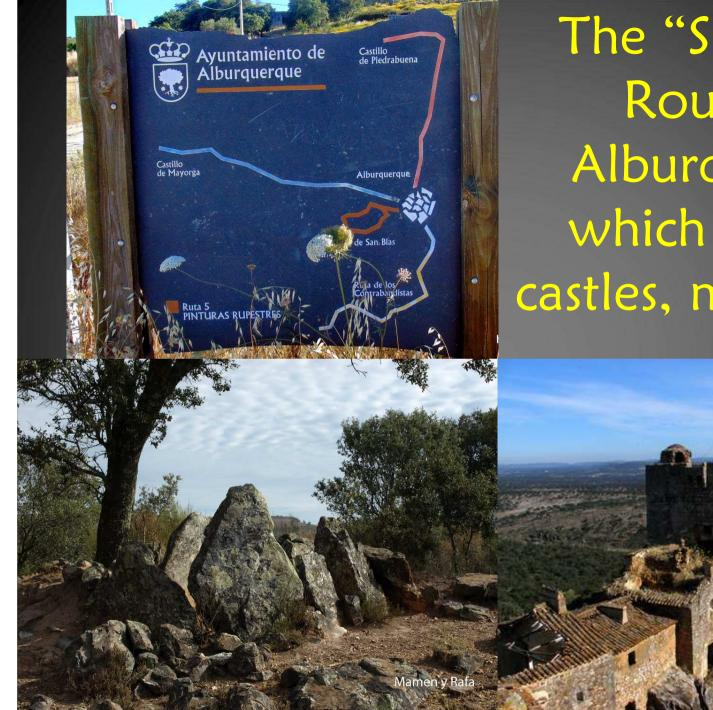
a) Historic or historic-artistic routes.



Project ITINERE 1337: Historic routes of pilgrimage to the monastery of Guadalupe



Many of these historic routes have a monographic local character, and the rock art is combined with other cultural elements (sanctuaries, castles, megaliths, archaeological remains...) and other natural values.



The "Smugglers Route" of Alburquerque, which includes castles, megaliths...

...and the rock paintings of the Risco de San Blas.

PINTURAS ESQUEMÁTICAS EN EL ABRIGO DEL RISCO DE SAN BLAS.

Conocidas desde comienzos del siglo XX las pinturas del Risco de San Blas ha sido uno de los primeros lugares con arte prehistorico escudados en la Península Ibérica.

CRONOLOGÍA

Las representaciones que podemos observar en esta abrigo se enmarcan entre la primera misal de IV millenio a.C. y la primera mitad del III milenio a.C. hace más de 5.000 años.

TÉCNICA

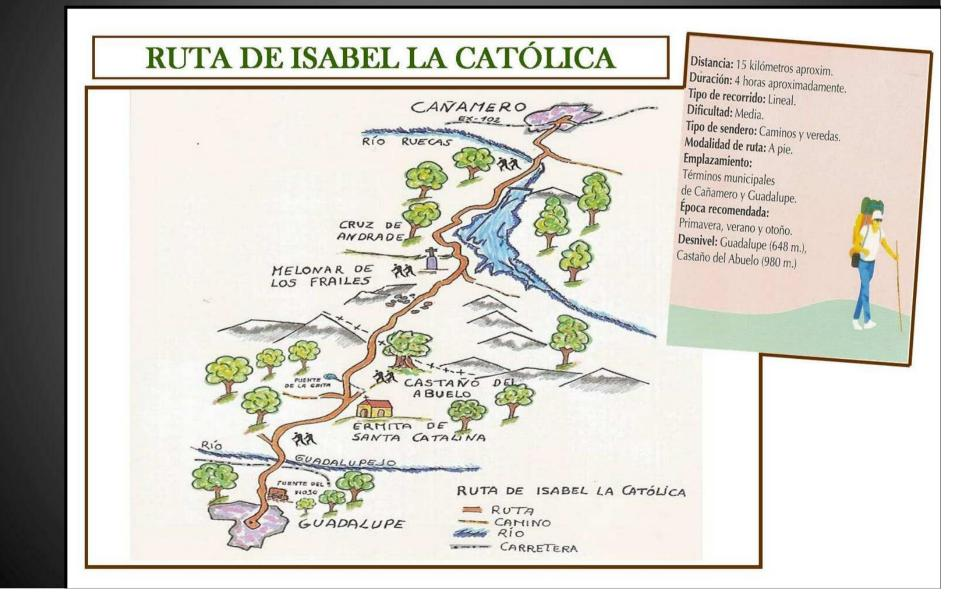
Todo el conjunto esta pinaso una color rojo realizada con agua y óxido de hieros Se literanan trazos de mayor grosor, aplicado directamente con el dedo, con oros más frei realizados con algún instrumento - una pluma, fora usertal, una pequeña rama ... a modo de pinel.

TILO. estilo de estas pinturas er clara quemácico, sunque con cieras concentes taca naturalismo que nos permenes per exemplas servar diversos modelos de conder sone las servar diversos modelos perionajes que computes persos de algeno de los perionajes de algeno de los perionajes persos de algeno de los perionajes de algeno de los perionajes persos de algeno de los perionajes de algeno de los perionajes de los perionajes de algeno d

....

for Manuel Pizarro FOTOCRAFP Y/Undag-dormida.blogspot.com In some cases we have proposed changes in traditional routes to enable the inclusion of sites with rock art.

Traditional cultural route of the queen Isabel the Catholic (Cañamero-Guadalupe).



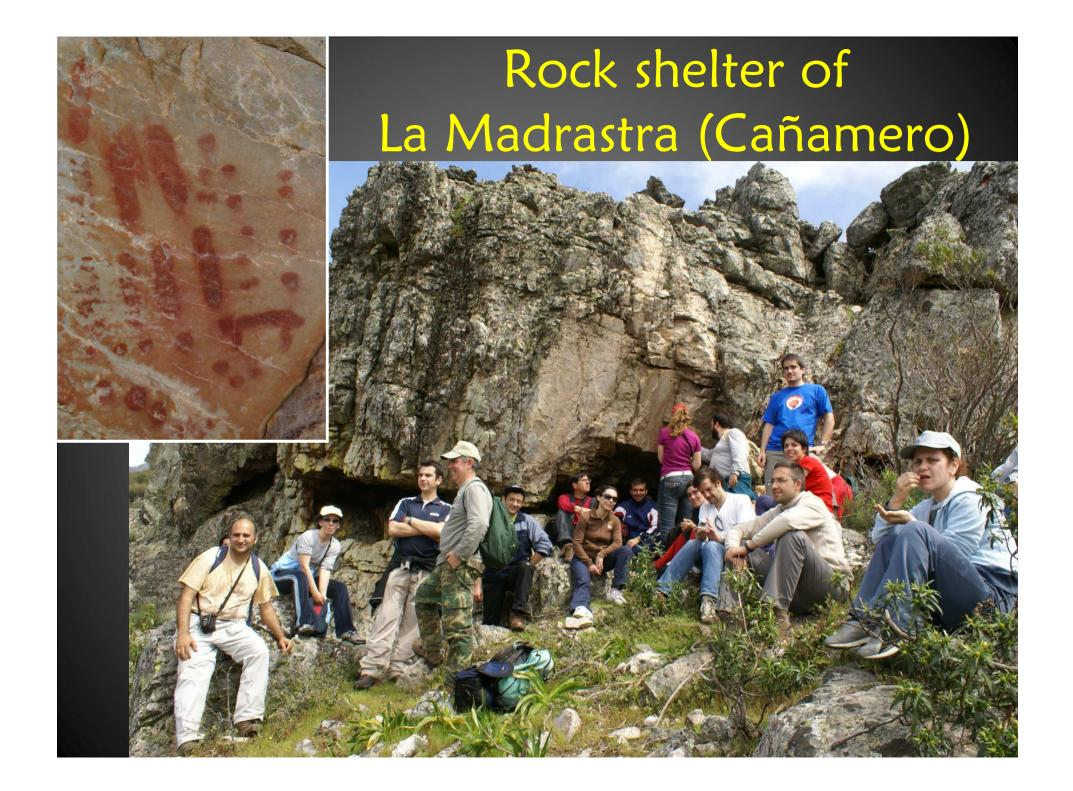
View of the cultural route of Isabel the Catholic (Cañamero-Guadalupe)



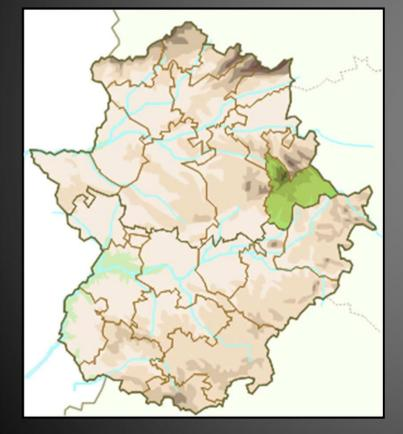




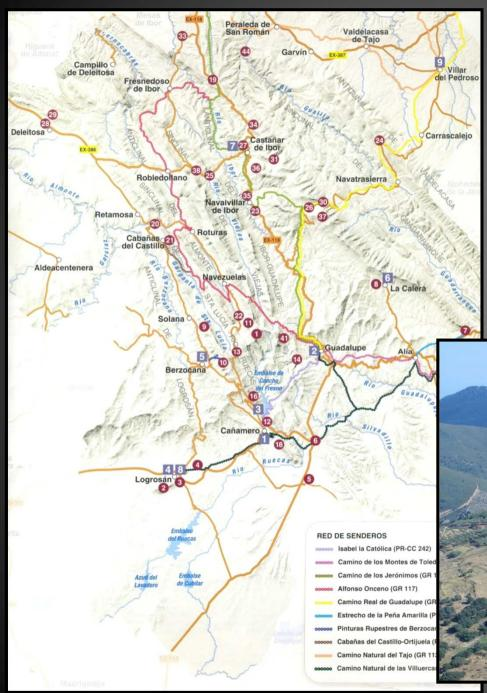
Rock shelter of Cancho de La Burra (Cañamero)



b) Itineraries of geological nature.



The declaration as Geopark in 2012 of the area of Las Villuercas (Cáceres) has generated numerous routes through the main "geosites", including sites with rock art.

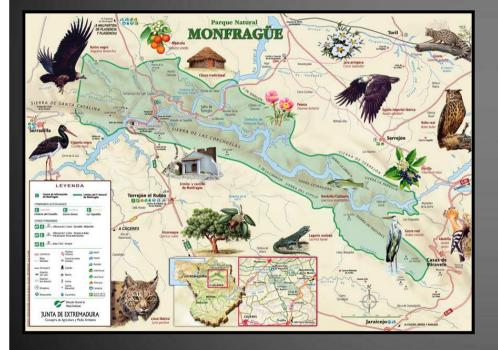





Geological Routes (Geosites)



c) Itineraries of natural, biological or landscape interest.



The National Park of Monfrague contains one of the most important Iberian reserves of the mediterranean landscape, flora and fauna ... and about 100 sites with rock art.




d) Finally, some sites with rock art in Extremadura have also been integrated in specific cultural routes of rock art, for example, the project CARP (Prehistoric Rock Art Trails).



Part III: The protection and adequacy of sites with schematic rock paintings for the public visit. Grilles or fences have been used for the protection of shelters with rock art since the 70s of last century.

The grilles or fences as a traditional protection system of rock art.







Rock art shelters of Berzocana

Rock art station of La Calderita (La Zarza) (from 70s to 2009)



But the fences do not seem to be a very appropriate system for the following reasons: 1) It is an impact on the landscape, 2) It difficults the easy viewing of paintings, 3) It stimulates vandalic attitudes in visitors because of their dissatisfaction.

Therefore, we have developed in several rock shelters of Extremadura an integral process of study and suitability for the visit, with several stages: 1) Research: process of documentation or review of rock art manifestations.




Archaeological prospecting for the chronological characterization of rock art.






Mechanical cleaning of the natural patina of the rock art panels.



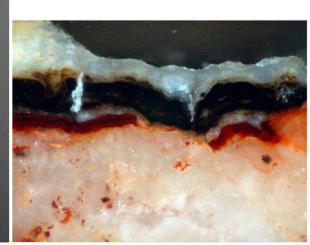
Mechanical cleaning of graffiti and surface dirt.







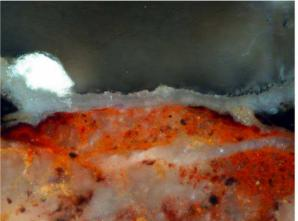
Collection of microsamples of pigment for analysis
















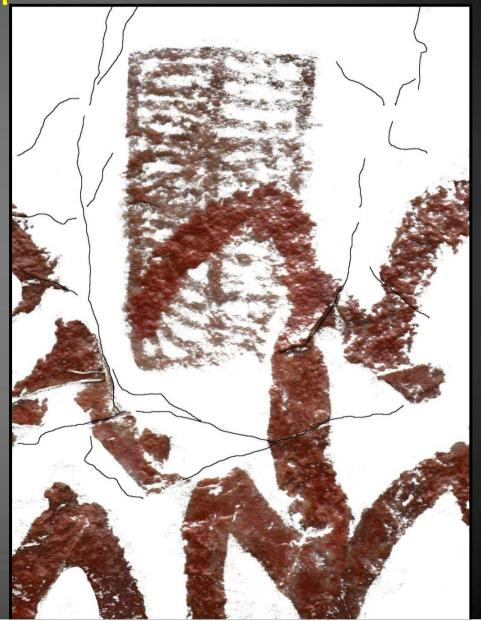
Digital photography and treatment of images.






Systematic registration of figures, details and superimpositions.




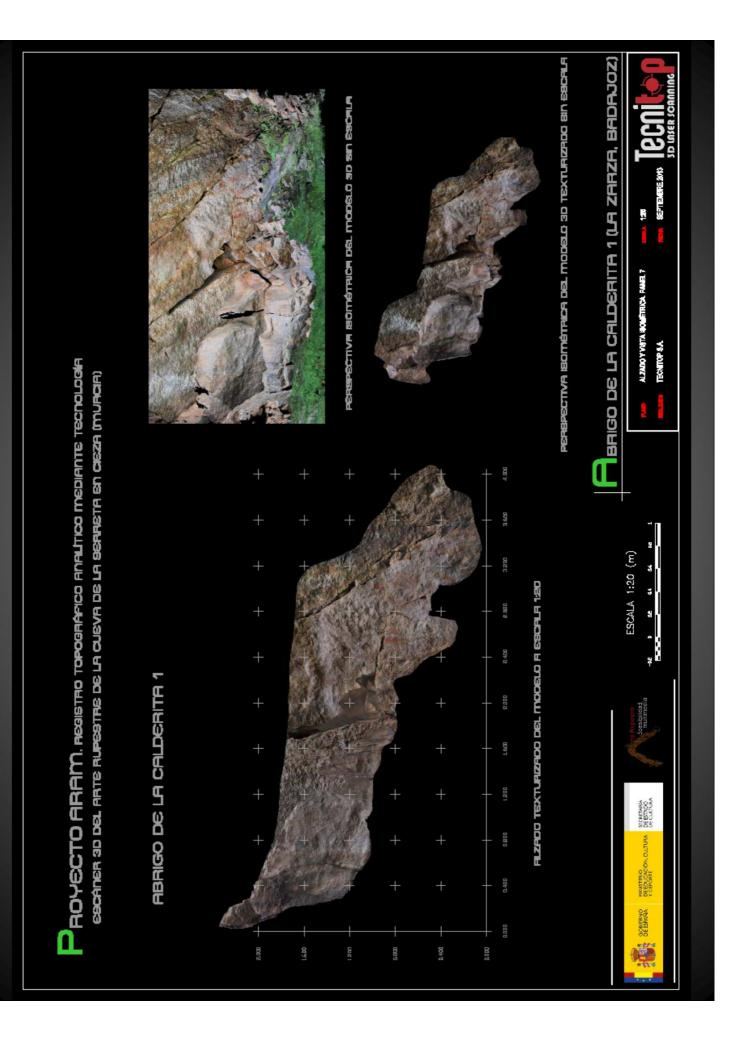


Reproductions through treatment of digital photography.



Topography of decorated panels with 3D laser scanner





2) Adequacy of the access to the decorated shelters.

Stalling of steps, ramps, poles and protection cables.



Signaling of the access to the rock art sites.









Installation of metal ramps-platforms for easier viewing of the rock art.



The ramps-platforms are reversible installations, and do not constitute a visual impact excessively visible in the landscape.




Ramps-platform of La Calderita (La Zarza)



The ramp-platform allows a good visibility of the paintings, and prevents direct contact of the visitors with the rock panels.








Design and display of explanatory-didactic panels

Edition of didactic guides for the visit.





ABRIGO DE LA CUEVA CHIQUITA O DE ÁLVAREZ CAÑAMERO, CÁCERES



LA CUEVA DEL CASTILLO DE MONFRAGÜE.





unto 5.

en la parte central del panel y alineadas en horizontal, encontramos tres agrupanás de motivos que presentan la asociación reiterada de figuras humanas de esque-forme y diferentes tocados, con figuras animales formadas por un trazo horizontal inco trazos verticales.



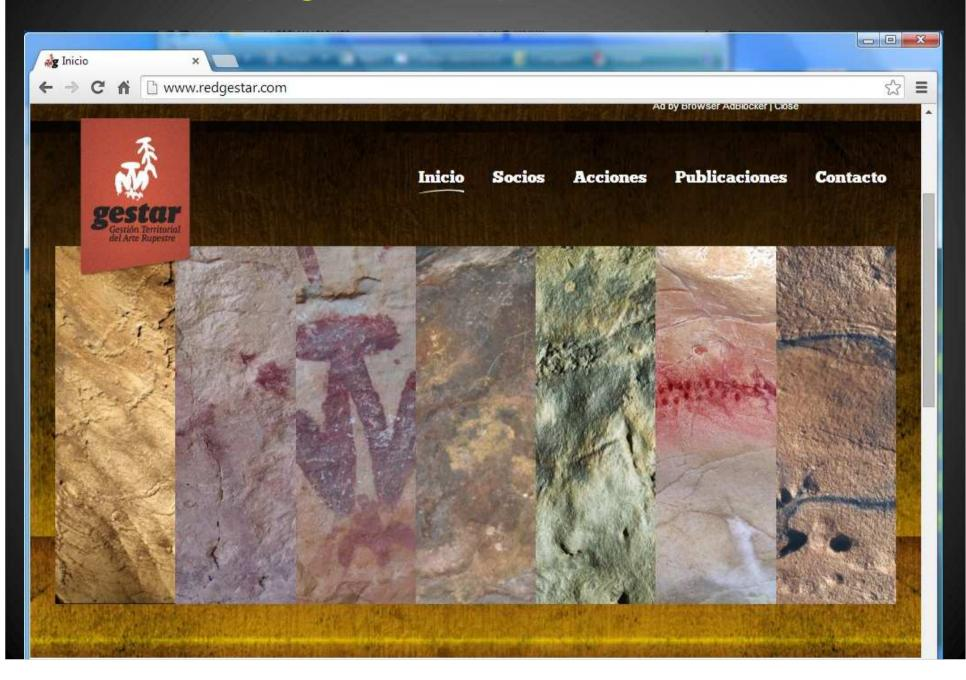
Part IV:

Outreach strategies and public awareness of the importance of the rock art heritage, especially integrated in the national project **GESTAR** (Territorial Management of Rock Art)



The project **GESTAR** (TERRITORIAL MANAGEMENT OF ROCK ART) is an inter-territorial cooperation project, granted by the Ministry of Agriculture, Food and Environment of Spain, which is aimed at adding value to the prehistoric heritage management in general, and of rock art in particular, as a way to contribute to the economic and social vitality of the rural territories that are integrated in the project.

Webpage of the project GESTAR




The main activities sponsored by the GESTAR project with the collaboration of other institutions (Government and University of Extremadura) are:

1) Divulgation lectures.

Lectures on rock art adressed to the local population and groups of interest (students, teachers, tourist guides, managers...)

(Preferably lectures given at the sites with rock art, as they are much more didactic, attractive and effective)





Experimental archaeology for groups of students.

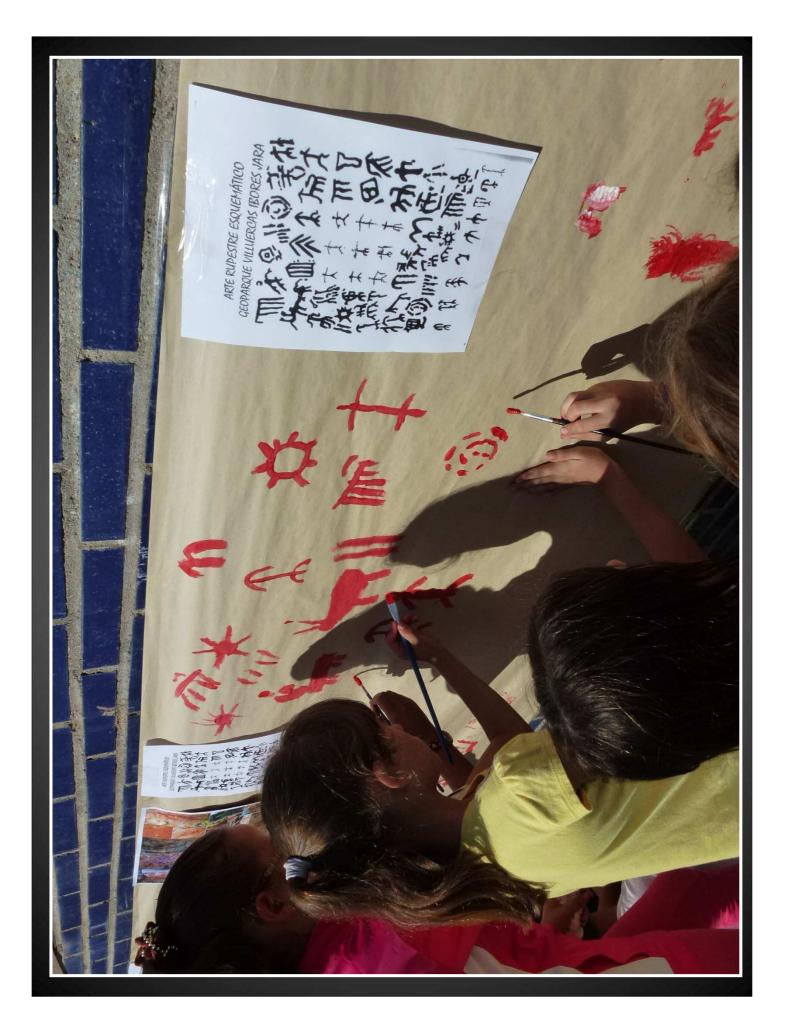




Preparation of mineral pigments for the elaboration of the rock paintings

Manufacture of pigments and realization of rock paintings with children in the schools.





Photographic displays.





Other activities:

Sponsorship of a place with rock art by students in a local secondary school...



...or "rock art" gastronomy contests.



Part V: Results.

The suitability of sites with rock art for its public visit and their integration into cultural routes as a tourist resource in disadvantaged rural areas is an initiative that started in Extremadura in 2007.

To date, the proposal has had a essentially regional and local impact throughout organized groups of students, excursionists, walkers... in the context of local activities and celebrations.

However, the inclusion of several sites of rock art in CARP, the declaration of the Geopark Villuercas-Ibores-Jara in 2012, or the inclusion of the rock art of Extremadura in national and international databases begins to generate a growing and promising rock art foreign tourism.

But a lot remains to be done...

Thank you for your attention!

